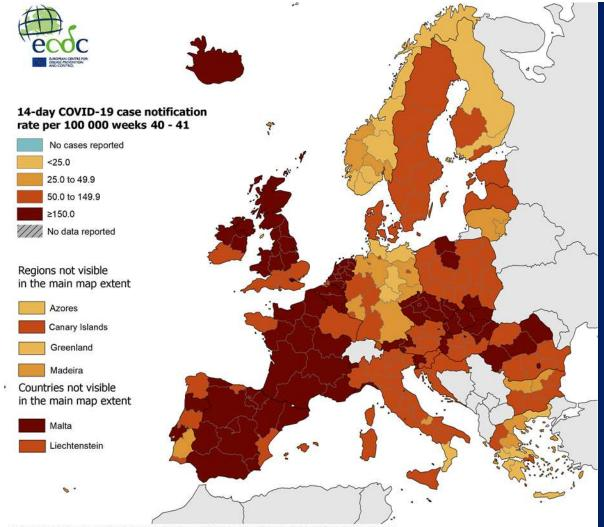
2021 PORTUGAL.EU **# TerritorialAgenda** a future for all places, a future for rural areas



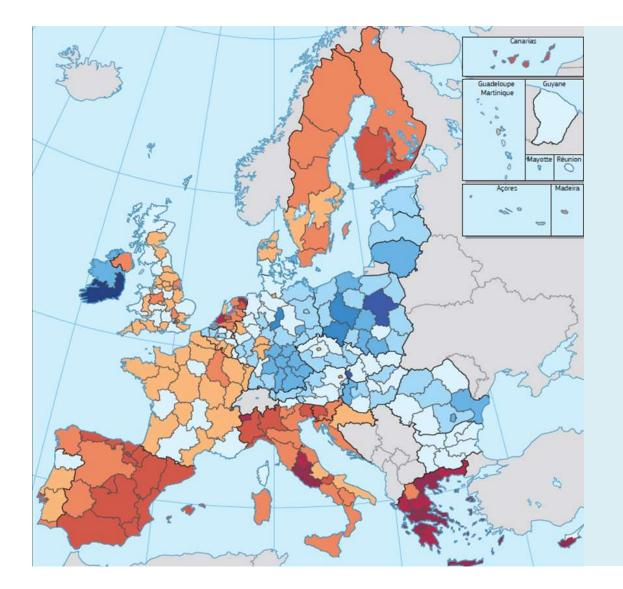
Administrative boundaries: © EuroGeographics © UN-FAO © Turkstat ©Kartverket ©Instituto Nacional de Estatística - Statistics Portugal. The boundaries and names shown on this map do not imply official endorsement or acceptance by the European Union. ECDC. Map produced on: 15 Oct 2020



Map of the present

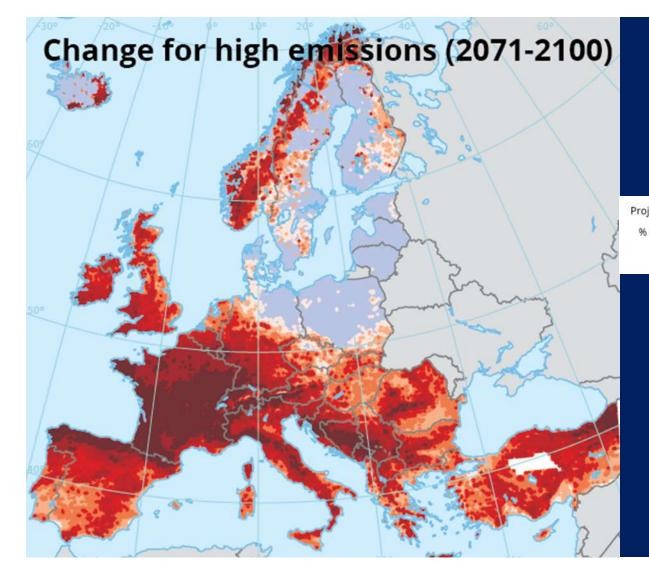
COVID-19 Pandemia

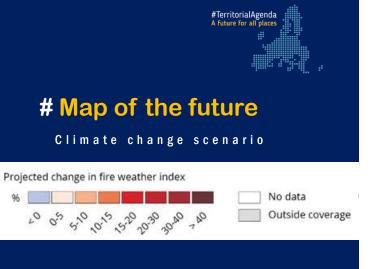
Source: European Center for Disease Control, 15.10.2020






Source: European Commission, 7th report on economic, social and territorial cohesion, 2017





Source: European Environment Agency, 03.12.2019



People and places drifting apart # Climate change **#** Demographic and societal imbalances **#** Loss of biodiversity and land consumption # Air, soil and water quality # Digitalisation & 4th industrial revolution # Secure, affordable and sustainable energy # Just Transition # Circular regional value chains

#TerritorialAgenda

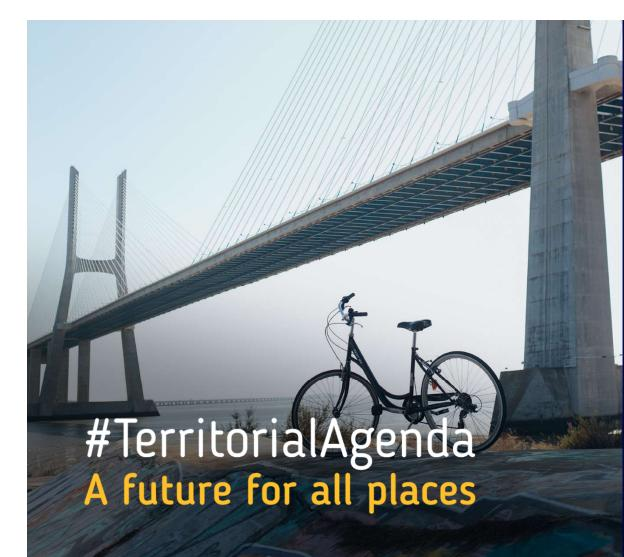
Landscape and natural and cultural heritage

#TerritorialAgenda A future for all places

People and places drifting apart # Climate change # Demographic and societal imbalances # Loss of biodiversity and land consumption # Air, soil and water quality # Digitalisation & 4th industrial revolution # Secure, affordable and sustainable energy # Just Transition # Circular regional value chains

#TerritorialAgenda

Landscape and natural and cultural heritage





A Just Europe# A Green Europe

A Just Europe

that offers future perspectives for all places and people

Harris



#BALANCED EUROPE

Better balanced territorial development supported by Europe's diversity

#FUNCTIONAL REGIONS

Convergent local and regional development, less inequality between places

INTEGRATION BEYOND BORDERS

Easier living and working across national borders



HEALTHY ENVIRONMENT

Better ecological livelihoods, climate-neutral and resilient towns, cities and regions

#CIRCULAR ECONOMY

Strong and sustainable local economies in a globalised world

SUSTAINABLE CONNECTIONS

Sustainable digital and physical connectivity of places

A Green Europe

that protects common livelihoods and shapes societal transition





#INTERGOVERNMENTAL COOPERATION all players are in charge

Local and regional levels

Cross-border, transnational, inter, intra-regional

Member States and neighboring countries, EU

PLACE-BASED APPROACH all sectors are in charge

Sector policy impacts

Multi-level governance

Cooperation between territories





STRATEGIC TERRITORIAL FOCUS

The spatial lens provides a strategic framework for the combination of challenges, capacities and potencial specif to each place

BETTER GOVERNANCE

Territorial approaches strengthen governance structures and cultures, boosting capacities, particularly at local level

BREAKING SILOS

Cross-cutting issues viewed beyond single sectors, allow for more integrated, sound and sophisticated responses and for increased combinations of multilevel partnerships and multi-funding solutions

INNOVATION AND EXPERIMENTATION

Experimental approaches are mostly needed to address territorial challenges and to find innovative solutions to complex problems





#PILOT ACTIONS

Test and develop practices and demonstrate how the territorial dimension of regional, national and European policies can be actively addressed

#INSPIRING EXAMPLES

52 Examples collected on territorial approaches in policy design and deliver

Want to know more about this? Visit www.territorialagenda.eu

#TerritorialAgenda A future for all places www.territorialagenda.eu

Elisa Vilares Portuguese Ministry of Environment and Climate Action evilares@dgterritorio.pt